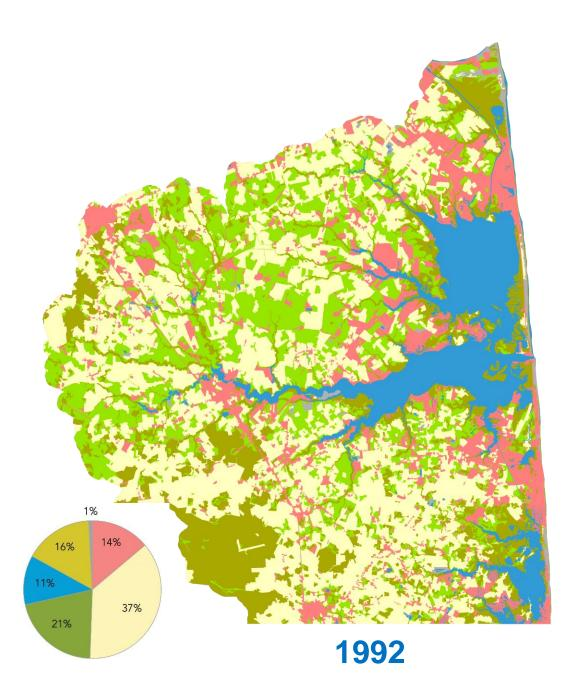
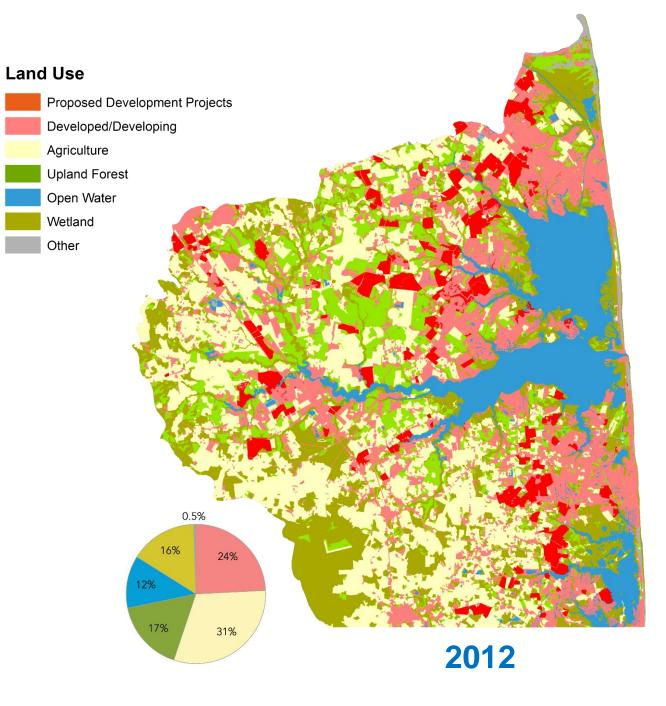


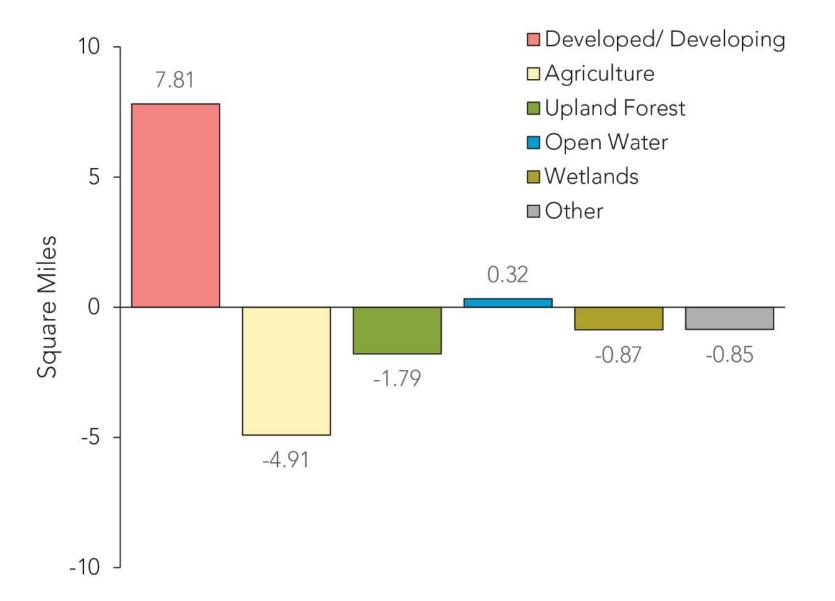
Watershed Reforestation

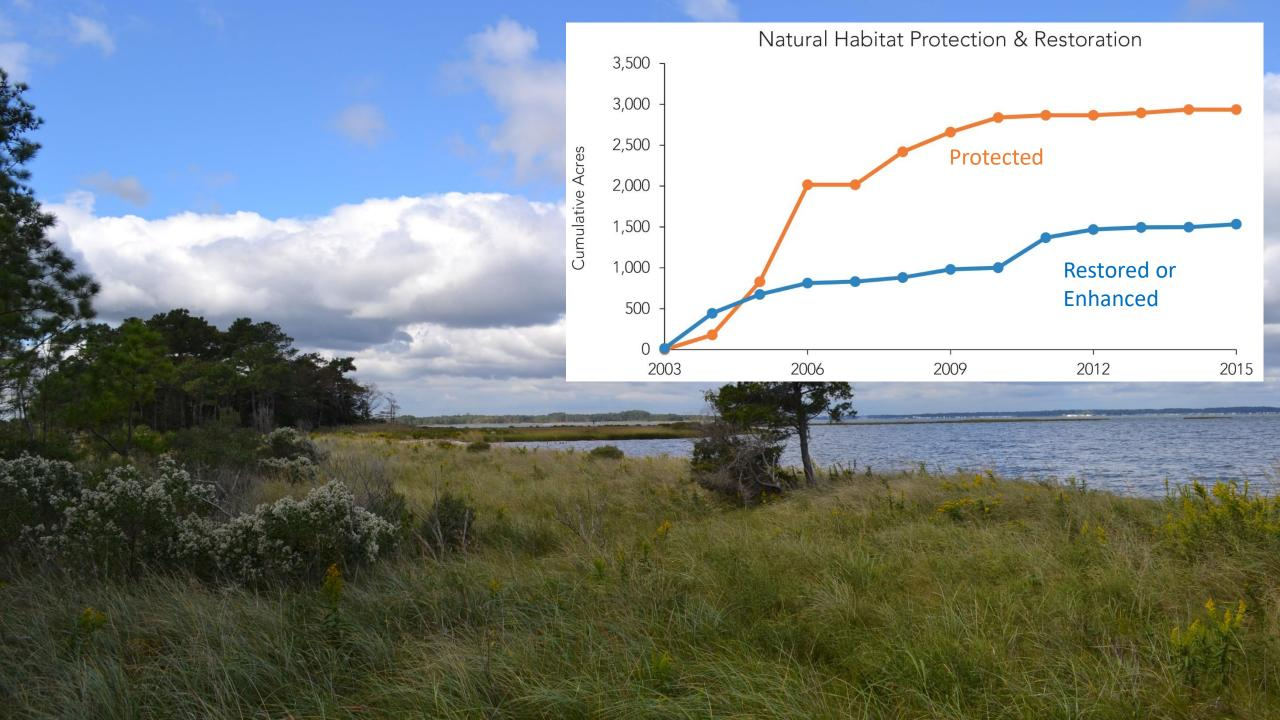
Dr. Marianne Walch CIB Science & Restoration Coordinator



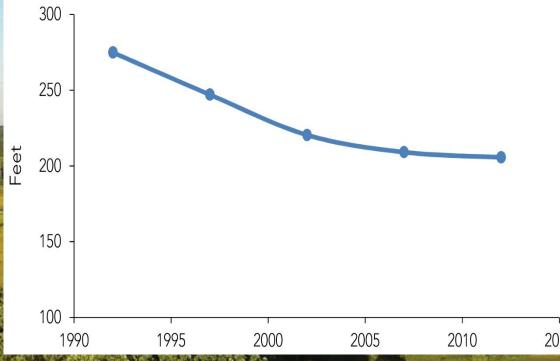


Changes in Land Use from 2007 to 2012





Average Width of Forested Buffers Between Waterways and Croplands





Preserve, Protect, and Restore

Priorities

- Protect remaining high-quality natural areas
- Restore degraded habitats
- Preserve/restore/expand forested buffers
- Connect fragmented habitats, interior forest
- Reintroduce species, remove stressors
- Improve water quality



Habitat Restoration Efforts at CIB



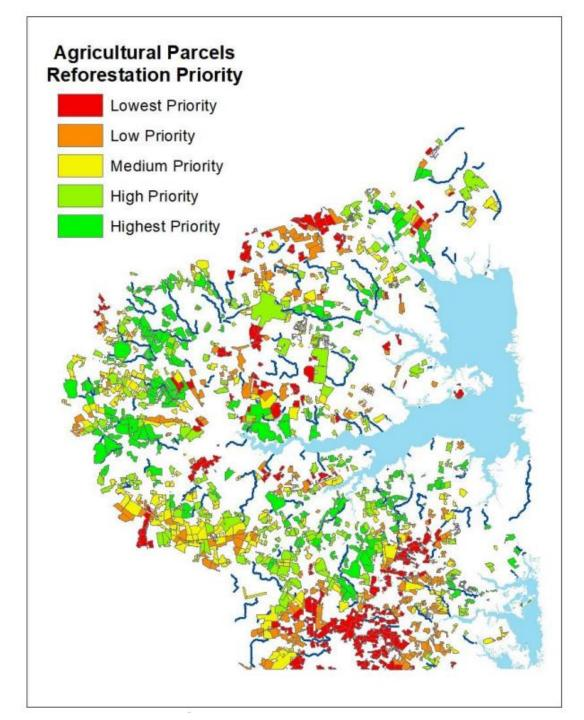






Watershed Reforestation Initiative & Planning

- Agricultural parcels prioritized to identify effective, voluntary projects
- Public and private lands
- Concept plans and costs
- Outcomes: N&P reductions, interior forest, carbon sequestration



					Total N Reduction	Total P Reduction	Interior Forest	CO2 Sequestered (lbs over 20		Date
Project Name	Landowner	Project Type	Acres	Cost	(lbs/yr)	(lbs/yr)	Created	years)	Priority	Available
Burbage Road	Sussex County	Reforestation	20	\$ 26,251.93	340	8	3	39,606,082	Low	2018
Assawoman Wildlife Area -	DNREC Div. Fish	Reforestation	3.5	\$ 4,001.16	59.5	1.4	4	6,931,411	Highest	2018
Mulberry Landing Road	& Wildlife	Habitat Island	3.5	\$ 7,339.86	59.5	1.4			Highest	2018
0.01	Trst. of the Protestant							20.000.000		
Ogre Drive	Church of DE	Reforestation	43.29	\$ 21,904.74	1775	58	-	39,606,082	Highest	2018
Seppi Road	Henry Seppi	Reforestation	40.83	\$ 20,659.98	649	16	-	37,346,442	Highest	2018
Assawoman	DNREC Div. Fish	Reforestation	14.5	\$31,402.79	246.5	5.8	9.8	28,709,904	Highest	2019
Wildlife Area	& Wildlife	Habitat Island	14.5	\$37,274.79	246.5	5.8	-	-	Highest	2019
Piney Neck & Adams Road	Sussex County	Reforestation	58	\$65,604.63	986	23.2	77	80,404,368	Lowest	2019
Midlands Wildlife Area - Morris Tract	DNREC Div. Fish & Wildlife	Reforestation	28	\$ 22,980.00	476	11.2	40	55,451,288	Highest	2019
Assawoman Wildlife Area - Piney Point	DNREC Div. Fish									
Tract	& Wildlife	Reforestation	20	\$ 27,305.29	340	8	15	39,606,082	High	2019
Lighthouse Road	Sussex County	Reforestation	9.6	\$ 19,107.52	163.2	3.8	4	19,005,929	Low	2022
Glade Farm Road	DNREC Div. Parks & Recreation	Reforestation	25.88	\$ 17,547.33	1,113	36	-	51,250,853	High	2024
		Totals:	263.6	\$252,387.95	6,148.2	171.4	93.8	397,918,441		



Angola Neck Preserve Perry Tract

- Planted in four phases 2014-2017;
- 38.4 acres, 34,000 trees
- 20 acres interior forest created
- 652 lbs TN, 16 lbs TP removed
- >12 million lbs CO₂ sequestered over 20 years



Angola Neck Preserve Perry Tract





Bullseye Ferry Landing Preserve



Bullseye Ferry Landing Preserve



Sassafras Landing, AWA











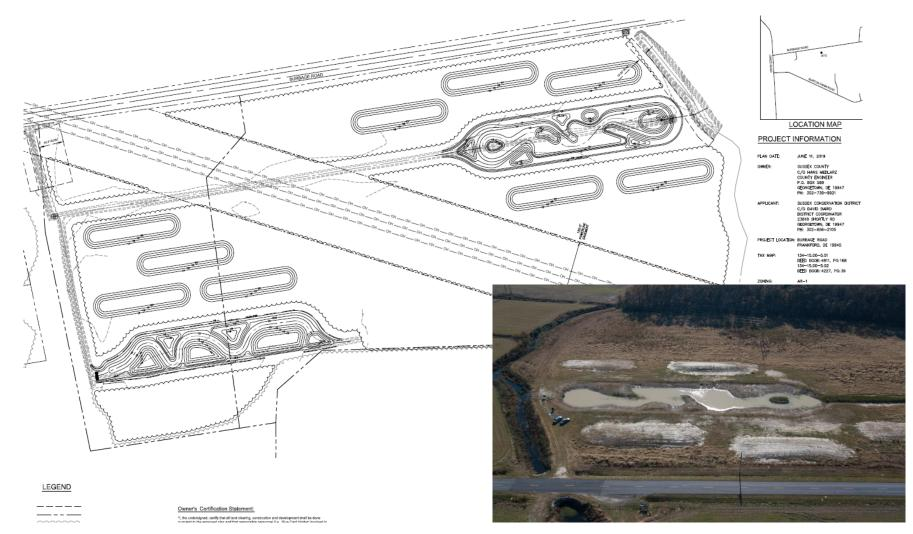
Muddy Neck, AWA



Muddy Neck, AWA



Burbage Road Wetland and Reforestation



Burbage Road Wetland and Reforestation

Partners: Sussex County, Sussex Conservation District

Objectives:

- 20 acre parcel taken out of production
- Drainage ditch converted to 1.8 acre treatment wetland BMP
- 7 acres planted in 3,000 native trees

Importance:

- 119 lb TN, 2.8 lb TP reduced
- Biodiverse, native forest habitat
- Stormwater credits for Sussex County

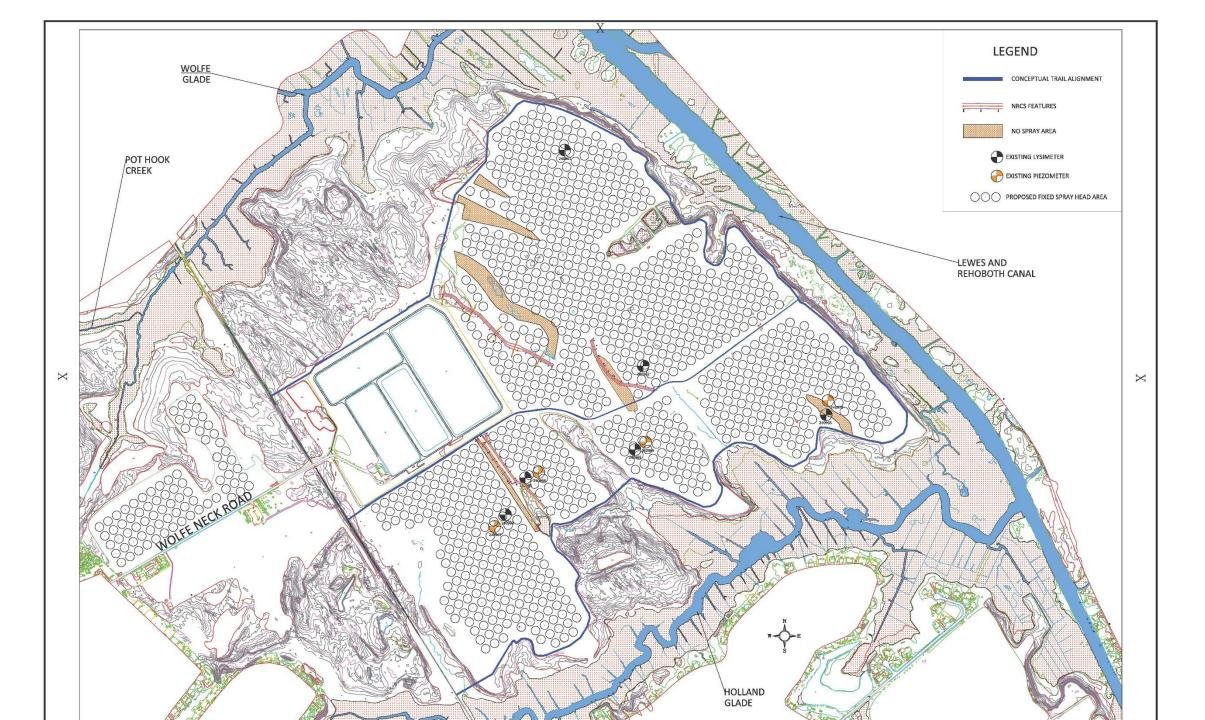


Great Cypress Swamp - Long Field

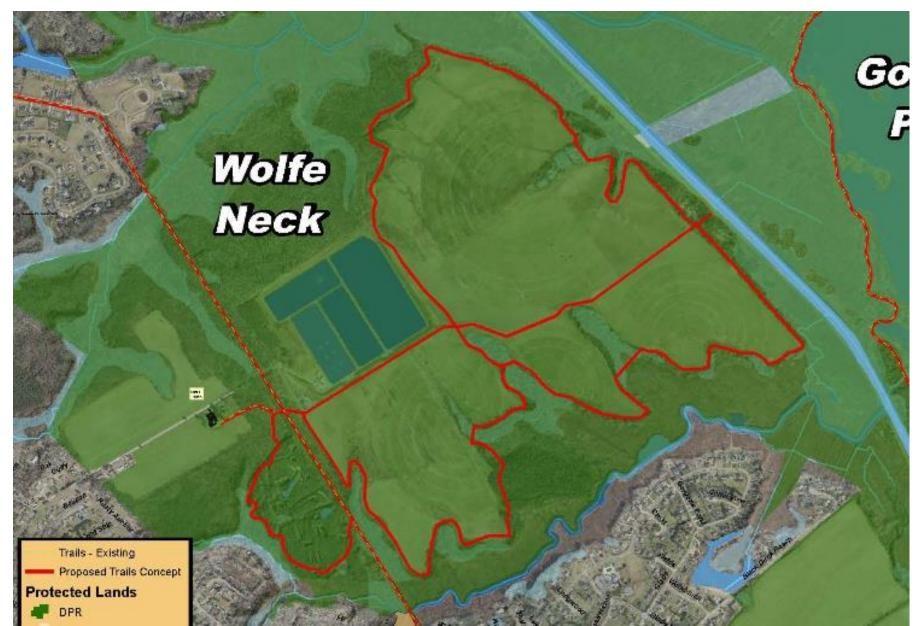


Wolfe Neck WWTP






Wolfe Neck - Trails



Monitoring and Maintenance







DELAWARE CENTER FOR THE INLAND BAYS Research. Educate. Restore.

Get on board with the bays. inlandbays.org

Rehoboth | Indian River | Little Assawoman